**Bentley**<sup>®</sup>

# One Application-Start to Finish

OpenRoads<sup>™</sup> Designer Does It All

# **Table of Contents**

#### Page

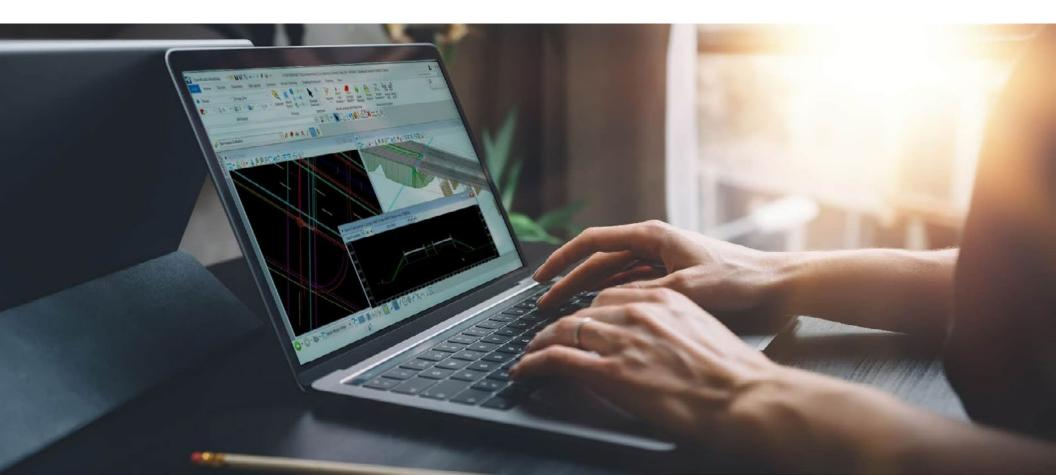
5					
3	Introduction				
4	Engineering Is Complicated. Your Software Doesn't Have to Be.				
5	Meet OpenRoads Designer				
6	One Application from Start to Finish				
	7 Data and Design Integration				
	8 Detailed Road Design				
	9 Drainage and Utilities				
	10 2D, 3D, and Beyond				
12	Infrastructure Industry Trends				
13	OpenRoads Designer: Software of Choice for Road Design				
14	Use Cases				
	14 CDOT				
	15 WSP				
	16 AFRY				
17	Additional Solutions for Road Design Project Delivery				
18	End-to-end Solutions for Infrastructure Projects				
19	Getting Started				



# As Engineers, We Get It.

Each day, you face increasing demands for engineering accuracy, contract compliance, and the production of a variety of deliverables, all within firm deadlines. No pressure!

You need an application that makes your job easier, not harder. That's why we built OpenRoads Designer—with all aspects of road design in one application—so you can easily meet project requirements on time, every time, regardless of change.



### Engineering Is Complicated. Your Software Doesn't Have to Be.

- Why does it have to be so manual and tedious?
- How can I ensure accuracy across thousands of components every time there is a design change?
- How do I know what will work with other team members on the project?
- Why do I need multiple applications and data translations for one project?

### There is a better way...




### Meet OpenRoads Designer to Improve Efficiency and Productivity

Traditional 2D methods are manual and tedious, as well as full of communication and data gaps, leaving you frustrated, exhausted, and with a project that is costing you resources, time, and money.

### De-stress with OpenRoads Designer.

It is one design application for surveying, site, road, drainage, utilities, plan production, and more, featuring:



# **One Application from Start to Finish**

### **Data and Design Integration**

You don't work in a silo and neither should your software. From integrating existing real-world conditions, to working with other project partners, OpenRoads Designer makes it easy to work with different data types, multiple disciplines, and geographically dispersed teams.

### **Detailed Road Design**

OpenRoads Designer is all you need for geometrics, surveying, drainage, utilities, quantity takeoffs, cut and fill, site grading, lane configurations, and mobility.

### **Drainage and Utilities**

From creating models based on 2D artifacts and external data, to addressing steady and unsteady state hydraulics and hydrology, to BIM and plans production, you'll reduce design time with a complete set of resources in one application.

### 2D, 3D, and Beyond

Whether you need to produce traditional 2D deliverables, advance to 3D modeling, support digital transformation, or all of the above, OpenRoads Designer does it all.



### **Data and Design Integration**

OpenRoads Designer makes collaboration on 2D and 3D models easier and more efficient than ever. From team-level and work-in-progress collaboration, to project-level multidiscipline coordination, project managers, reviewers, site workers, and inspectors can view designs, perform virtual walkthroughs, query model information, and analyze embedded property data. These tasks can all be done directly in the application or using a web browser.

#### **Open Modeling Environment**

Project team members can incorporate data types across multiple disciplines, which means less manual work and errors. Users benefit from full data/design transparency.

#### Manage Data with Ease

The software's flexibility offers team members the ability to organize project files and data as needed, further removing discipline and organization silos.

#### **Maintain Design Intent**

Easily maintain rules and relationships because every design update will automatically reflect the most recent and accurate representation of your project.

#### Share the Wealth of Data

OpenRoads Designer accommodates today's project needs and provides users with accurate information that benefits team members throughout the asset lifecycle.

### Watch the video >



# **Detailed Road Design**

Roadway designers and engineers require software that seamlessly collaborates across disciplines, addresses growing industry demands, and includes automation to remove tedious manual work. Whether you need to produce traditional 2D deliverables or advance to 3D modeling, OpenRoads Designer is the single application that addresses all your critical business issues so you can meet project requirements for your road design and maintenance projects.

#### Start with Real Data

Create accurate, georeferenced 3D designs with real-world context through the seamless integration of reality data and design information.

#### Create, Reuse, and Save Time

Create commonly used geometric layouts that can maintain constraints and relationships. Make modifications at any time and watch your design update.

#### Win Them Over

Dynamic change management and visualization capabilities give you the confidence to make any design change and obtain stakeholder buy-in.

### **Mitigate Risk**

Reduce errors, omissions, and changes during construction with streamlined design, reviews, and approvals associated with a model-based project approach.

### Watch the video >



# **Drainage and Utilities**

3D models of drainage and utilities are quickly becoming a necessity. However, road design, drainage design, and utilities modeling are often completed by separate team members that utilize different software applications. Working in a vacuum leads to lack of coordination across disciplines, costly mistakes from out-of-date data, and missed opportunities to address conflicts.

### **Existing Utilities**

Model existing utilities using the Extract from Graphics feature or leverage ModelBuilder to import utilities from a variety of external file formats and databases.

### **Proposed Drainage**

Changes made to the road project automatically and accurately update the drainage design to include new, modified proposed drainage system designs.


### **Steady State Flow Analysis**

Compute peak flows for an analysis scenario or compute a design scenario. Switch between scenarios and see your model update.

### **Unsteady State Flow Analysis**

Conduct critical storm analysis, show overflows, see pond hydraulics, compare scenarios with graphs and symbology, and utilize analytic symbology.

Watch the video >



# 2D, 3D, and Beyond

Even as the transportation industry moves toward 3D modeling, the need for a variety of deliverables continues to be part of the project workflow. With OpenRoads Designer, you can create the deliverables you need. Whether it's 2D or 3D, plans or models, digital or paper, the application is designed to allow you to work in all these mediums simultaneously, leveraging information from one to help populate the other.

### **Plans and Profiles**

Create profiles and cross sections from any point within your design. Reflect design changes automatically, and include details like surface features.

#### **Digital Deliverables**

Export digital deliverables to support industry BIM workflows. Include component attribution for a more efficient, data-rich design, while having the ability to create traditional 2D and 3D design deliverables.

### **Digital Twins**

OpenRoads Designer is a digital twin authoring environment. Your federated 3D models serve as the foundation for digital twins, and with Bentley Infrastructure Cloud, your assets will have an ever-evolving, reliable audit trail.

### **Today and Tomorrow**

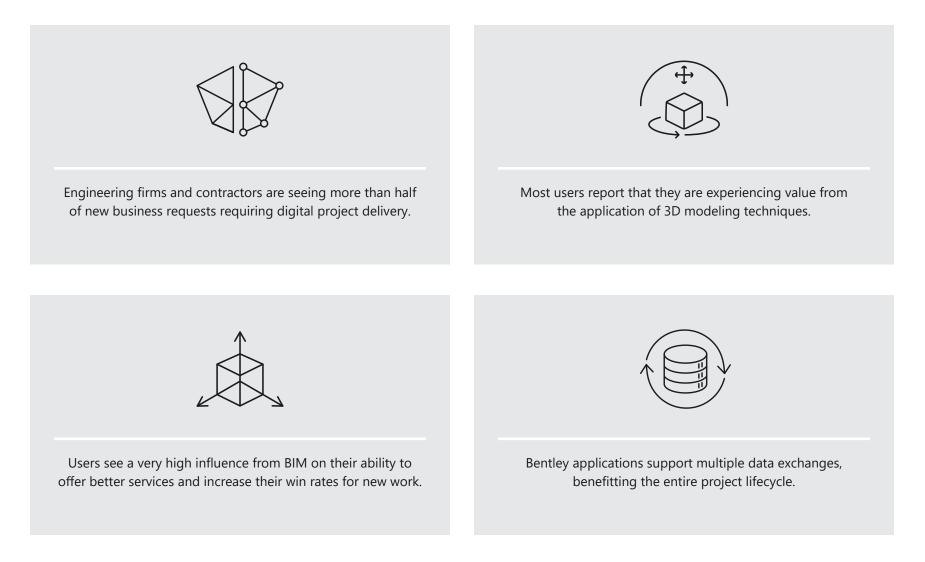
3D models can be leveraged for 4D scheduling and 5D cost estimation, bringing your design to constructed fruition on time and within budget.



Survey	Site	Road	Drainage and Utilities	Plan Production and Documentation
Read/write standard raw survey formats	Reality data integration, including point clouds, reality mesh, terrain data, imagery, and geospatial information	Horizontal and vertical geometry	Allocate and estimate stormwater loads	Plan, profile, and cross section sheet generation
Survey data reduction	Surface creation, design, and analysis	Profiles and cross sections	Hydraulics and hydrology modeling and analysis	Quantity and earthwork calculations
Feature coding for custom survey feature connectivity, display, and annotation	Parcel layout	Advanced roundabout design	Culvert design and analysis	Construction documentation
Adjustments: least squares, compass, crandall, and transit	Grading	Roadway and site feature modeling and analysis	Stormwater network design and analysis	BIM deliverables
Dynamic graphical and tabular editing of survey field book data	Horizontal and vertical alignments	Earthworks and quantities	Sanitary network design and analysis	
Terrain modeling	Profiles and cross sections	Civil cells for standard compliance, templates, and automation		
Export common data formats	Terrain modeling and analysis	Real-time design visualization		

# Infrastructure Industry Trends

Why Move Now?



# **OpenRoads Designer** Software of Choice for Road Design

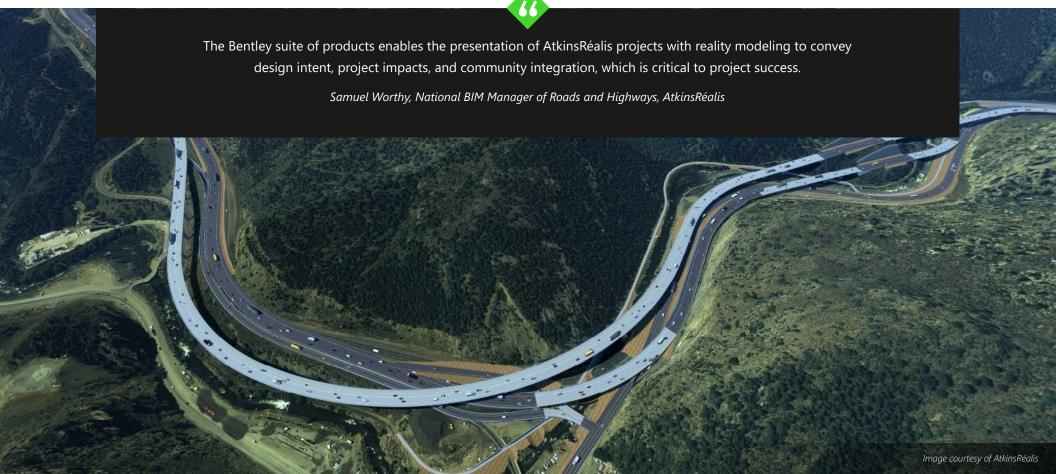
35+	44	37
Years Experience	U.S. DOT Agencies	European Countries
50%	29	50%
Canadian MOTs	Chinese Provinces	Australian States

See What Leading Design Firms Have Accomplished



### CDOT Alleviates Severe Bottlenecks Along Interstate, Connecting Major Mountain Resorts

Bentley technology provides a digital visual environment, saving 50,000 work hours and USD 7 million in project costs.



### WSP Drives Victoria's Transformational and Sustainable Transport Initiatives with Parkdale Level Crossing Removal

Bentley's digital twin technology optimized material usage, reducing resource hours by 15% and the carbon footprint by 30%.

Utilizing Bentley's software solutions—such as OpenBridge Modeler<sup>®</sup>, OpenRail<sup>®</sup>, and ProjectWise<sup>®</sup>— proved to be a game-changer for our multidiscipline rail project.

Matt Gillard, Design Area Manager for Parkdale Level Crossing, WSP Australia Pty. Ltd.

### AFRY Helps Scania Drive Toward Sustainable Transport with New Autonomous Vehicle Test Track

OpenRoads Designer and LumenRT<sup>™</sup> Optimize Constructability, Reducing Environmental Impact

Bentley software provided the AFRY team with a collaborative and interoperable design environment [where] engineering ideas were relatively easily introduced to the 3D data rich models [...] and then communicated to the project stakeholders with eye-catching visualizations.

Adam Wieczorek, Group Manager, AFRY

### **Additional Solutions for Road Design Project Delivery**



Solution for Project Managers Bentley Infrastructure Cloud Design Review powered by iTwin<sup>®</sup>

You no longer need native desktop applications to share and review design files.

- Run reports any time and view historical changes
- View civil quantities from within the application
- Have one less deliverable to print
- Make it accessible to all team members



Solution for Bridge Design OpenBridge Modeler

The cyclical relationship between roads and bridges is why they should be modeled together.

- Design and model any type of bridge
- Work in a user-friendly enivronment for roadway engineers
- Work with Bentley's library of civil data
- Be interoperable with OpenRoads Designer, OpenTunnel<sup>®</sup> Designer, ProStructures<sup>™</sup>, MicroStation<sup>®</sup>, and more



### Solution for Collaboration ProjectWise 365

A cloud-based connected data environment that allows you to easily manage, store, and share information.

- Leverage Microsoft
  365 technology
- Make collaborative BIM accessible and affordable
- Eliminate paper-based workflows
- Include third-party PDF review capabilities

### **End-to-end Solutions for Infrastructure Projects**



Solution for Surveyors/Inspectors iTwin Capture Modeler

Rapidly capture the as-built condition of an existing site or asset using iTwin Capture Modeler to quickly produce engineering-ready 3D models from photographs.



Solution for Construction SYNCHRO<sup>™</sup>

Improve safety, reliability, and predictability of construction projects with SYNCHRO, saving time and money by avoiding rework and identifying schedule issues ahead of time.



### Solution for Asset Management AssetWise®

Collect, analyze, and control relevant asset information with AssetWise, mitigating risk, increasing operational efficiency, and ensuring regulatory compliance.



### **Getting Started** OpenRoads Designer Makes It Easy to Work the Way You Want, Leaving You Time to Do What You Do Best.

Buy OpenRoads Designer at <u>Virtuosity</u><sup>\*\*</sup>. Virtuosity, a wholly owned division of Bentley, is an eCommerce store that makes it easy for organizations to buy 12-month, practitioner-named product licenses at affordable prices, along with the training you need to be successful. We call this the Virtuoso subscription, which provides access to our expert services, including one-to-one mentoring by Bentley product experts, personalized training for your team, and on-demand learning.

#### Experience the power of OpenRoads Designer.



Contact Us

© 2025 Bentley Systems, Incorporated. Bentley, the Bentley logo, AssetWise, iTwin, iTwin Capture Modeler, LumenRT, MicroStation, OpenBridge, OpenBridge, OpenRail, OpenRaid, OpenRoads, OpenRoads Designer, OpenTunnel, OpenTunnel Designer, ProjectWise, ProStructures, SYNCHRO, and Virtuosity are either registered or unregistered trademarks or service marks of Bentley Systems, Incorporated or one of its direct or indirect wholly owned subsidiaries. Other brands and product names are trademarks of their respective owners. 897800-25

